# ETSI TS 103 410-2 V1.1.2 (2020-05)



SmartM2M; Extension to SAREF; Part 2: Environment Domain Reference

RTS/SmartM2M-103410-2v112

Keywords data sharing, IoT, M2M, ontology, SAREF

### ETSI

#### 650 Route des Lucioles F-06921 Sophia Antipolis Cedex - FRANCE

Tel.: +33 4 92 94 42 00 Fax: +33 4 93 65 47 16

Siret N° 348 623 562 00017 - NAF 742 C Association à but non lucratif enregistrée à la Sous-Préfecture de Grasse (06) N° 7803/88

#### Important notice

The present document can be downloaded from: <u>http://www.etsi.org/standards-search</u>

The present document may be made available in electronic versions and/or in print. The content of any electronic and/or print versions of the present document shall not be modified without the prior written authorization of ETSI. In case of any existing or perceived difference in contents between such versions and/or in print, the prevailing version of an ETSI deliverable is the one made publicly available in PDF format at <a href="http://www.etsi.org/deliver">www.etsi.org/deliver</a>.

Users of the present document should be aware that the document may be subject to revision or change of status. Information on the current status of this and other ETSI documents is available at <u>https://portal.etsi.org/TB/ETSIDeliverableStatus.aspx</u>

If you find errors in the present document, please send your comment to one of the following services: https://portal.etsi.org/People/CommiteeSupportStaff.aspx

#### **Copyright Notification**

No part may be reproduced or utilized in any form or by any means, electronic or mechanical, including photocopying and microfilm except as authorized by written permission of ETSI. The content of the PDF version shall not be modified without the written authorization of ETSI. The copyright and the foregoing restriction extend to reproduction in all media.

> © ETSI 2020. All rights reserved.

DECT<sup>™</sup>, PLUGTESTS<sup>™</sup>, UMTS<sup>™</sup> and the ETSI logo are trademarks of ETSI registered for the benefit of its Members.
3GPP<sup>™</sup> and LTE<sup>™</sup> are trademarks of ETSI registered for the benefit of its Members and of the 3GPP Organizational Partners.
oneM2M<sup>™</sup> logo is a trademark of ETSI registered for the benefit of its Members and of the oneM2M Partners.
GSM<sup>®</sup> and the GSM logo are trademarks registered and owned by the GSM Association.

## Contents

Intelle	ectual Property Rights.		4
Forev	vord		4
Moda	l verbs terminology		4
1	Scope		5
2	References		5
2.1	Normative reference	3	5
2.2		28	
3	Definition of terms, sy	mbols and abbreviations	5
3.1	Terms		5
3.2	Symbols		
3.2	Abbreviations		6
4	SAREF4ENVI ontolo	gy and semantics	6
4.1	Introduction		
4.2	SAREF4ENVI		7
4.2.1	General overviev	,	7
4.2.2	Physical Object I	lierarchy	8
4.2.3	Devices and Mea	surements	9
4.2.4	Devices		
4.2.5	Systems and Phy	sical Objects	
4.2.6	Photometers		
4.2.7		Points and Light	
4.3	Observations about S	AREF4ENVI	
Anne	x A (informative):	Approach	
Anne	x B (informative):	Bibliography	
Histo	ry		

## Intellectual Property Rights

### **Essential patents**

IPRs essential or potentially essential to normative deliverables may have been declared to ETSI. The information pertaining to these essential IPRs, if any, is publicly available for **ETSI members and non-members**, and can be found in ETSI SR 000 314: "Intellectual Property Rights (IPRs); Essential, or potentially Essential, IPRs notified to ETSI in respect of ETSI standards", which is available from the ETSI Secretariat. Latest updates are available on the ETSI Web server (https://ipr.etsi.org/).

Pursuant to the ETSI IPR Policy, no investigation, including IPR searches, has been carried out by ETSI. No guarantee can be given as to the existence of other IPRs not referenced in ETSI SR 000 314 (or the updates on the ETSI Web server) which are, or may be, or may become, essential to the present document.

### Trademarks

The present document may include trademarks and/or tradenames which are asserted and/or registered by their owners. ETSI claims no ownership of these except for any which are indicated as being the property of ETSI, and conveys no right to use or reproduce any trademark and/or tradename. Mention of those trademarks in the present document does not constitute an endorsement by ETSI of products, services or organizations associated with those trademarks.

### Foreword

This Technical Specification (TS) has been produced by ETSI Technical Committee Smart Machine-to-Machine communications (SmartM2M).

The present document is part 2 of a multi-part deliverable covering SmartM2M; Extension to SAREF, as identified below:

- Part 1: "Energy Domain";
- Part 2: "Environment Domain";
- Part 3: "Building Domain";
- Part 4: "Smart Cities Domain";
- Part 5: "Industry and Manufacturing Domains";
- Part 6: "Smart Agriculture and Food Chain Domain";
- Part 7: "Automotive Domain";
- Part 8: "eHealth/Ageing-well Domain";
- Part 9: "Wearables Domain";
- Part 10: "Water Domain".

## Modal verbs terminology

In the present document "shall", "shall not", "should", "should not", "may", "need not", "will", "will not", "can" and "cannot" are to be interpreted as described in clause 3.2 of the ETSI Drafting Rules (Verbal forms for the expression of provisions).

"must" and "must not" are NOT allowed in ETSI deliverables except when used in direct citation.

#### 1 Scope

The present document presents the SAREF extension for the environment domain, focused in a light pollution scenario from the STARS4ALL H2020 project.

#### 2 References

#### 2.1 Normative references

References are either specific (identified by date of publication and/or edition number or version number) or non-specific. For specific references, only the cited version applies. For non-specific references, the latest version of the referenced document (including any amendments) applies.

Referenced documents which are not found to be publicly available in the expected location might be found at https://docbox.etsi.org/Reference/.

NOTE: While any hyperlinks included in this clause were valid at the time of publication, ETSI cannot guarantee their long term validity.

The following referenced documents are necessary for the application of the present document.

[1] ETSI TS 103 264 (V3.1.1) (02-2020): "SmartM2M; Smart Applications; Reference Ontology and oneM2M Mapping".

#### 2.2 Informative references

References are either specific (identified by date of publication and/or edition number or version number) or non-specific. For specific references, only the cited version applies. For non-specific references, the latest version of the referenced document (including any amendments) applies.

NOTE: While any hyperlinks included in this clause were valid at the time of publication, ETSI cannot guarantee their long term validity.

The following referenced documents are not necessary for the application of the present document but they assist the user with regard to a particular subject area.

- ETSI TR 103 411: "SmartM2M; Smart Appliances; SAREF extension investigation". [i.1]
- Zamorano, J., García, C., González, R, Gallego, J., Pascual, S., Tapia, C., Nievas, M., Sánchez, A., [i.2] Cardiel, N. Deliverable D4.1: "Photometer sensor (prototype)". STARS4ALL project. March 30th, 2016.
- [i.3] "Variación espacial, temporal y espectral de la contaminación lumínica y sus fuentes: Metodología y resultados". Ph.D. thesis. Universidad Complutense de Madrid. February, 2015.
- NOTE: Available at http://eprints.ucm.es/31436/.

#### 3 Definition of terms, symbols and abbreviations

#### 3.1 Terms

For the purposes of the present document, the following terms apply:

ontology: formal specification of a conceptualization, used to explicit capture the semantics of a certain reality

### 3.2 Symbols

Void.

### 3.2 Abbreviations

For the purposes of the present document, the following abbreviations apply:

ESCP	École Supérieure de Commerce de Paris
OM	Ontology of units of Measure
OWL	Web Ontology Language
OWL-DL	Web Ontology Language Description Logic
RDF	Resource Description Format
RDF-S	Resource Description Format Schema
SAREF	Smart Applications REFerence ontology
TESS	Telescope Encoder and Sky Sensor
TR	Technical Report
TS	Technical Specification
WGS84	World Geodetic System 1984
	-

## 4 SAREF4ENVI ontology and semantics

## 4.1 Introduction

The present document is the technical specification of SAREF4ENVI, an extension of SAREF [1] for the environment domain. The extension was created in collaboration with domain experts in the field of light pollution currently working in the STARS4ALL European H2020 project (<u>http://www.stars4all.eu/index.php/lpi/</u>). The STARS4ALL project is composed by partners such as Universidad Politécnica de Madrid, Universidad Complutense de Madrid, ESCP Europe, Leibniz Institute of Freshwater Ecology and Inland Fisheries, Instituto de Astrofísica de Canarias, University of Southampton, Europan Crowdfunding Network, and CEFRIEL (Società Consortile a Responsabilita Limitata).

SAREF4ENVI has two main aims: on the one hand, to be the basis for enabling the use of SAREF in the environment domain and, on the other hand, to exemplify how to enable interoperability between environmental devices in cooperation.

SAREF4ENVI is an OWL-DL ontology that extends SAREF with 32 classes (24 defined in SAREF4ENVI and 7 reused from the time, SAREF and geo ontologies), 24 object properties (22 defined in SAREF4ENVI and 2 reused from the SAREF and geo ontologies), 13 data type properties (9 defined in SAREF4ENVI and 4 reused from the SAREF ontology), and 24 individuals (9 defined in SAREF4ENVI and 12 reused from the OM ontology). SAREF4ENVI focuses on extending SAREF for photometers to solve the lack of interoperability between sensors that can measure and share information about light pollution. Such extension involves the following use cases (more details can be found in ETSI TR 103 411 [i.1]):

- Use case 1: Monitor light pollution in a city, through the data collected by photometers about the magnitude of the light emitted in a given area.
- Use case 2: Adjust lampposts light intensity due to high pollution, after identifying the most contaminating lampposts and therefore the areas where more energy is being thrown away.
- Use case 3: Register a photometer, in which a new collection of photometers is incorporated into an existing sensor network.

The prefixes and namespaces used in SAREF4ENVI and along this document are listed in Table 1.

Prefix	Namespace
base (s4envi)	https://saref.etsi.org/saref4envi/
saref	https://saref.etsi.org/core/
geo	http://www.w3.org/2003/01/geo/wgs84_pos#
owl	http://www.w3.org/2002/07/owl#
rdf	http://www.w3.org/1999/02/22-rdf-syntax-ns#
rdfs	http://www.w3.org/2000/01/rdf-schema#
om	http://www.wurvoc.org/vocabularies/om-1.8/
xsd	http://www.w3.org/2001/XMLSchema#

Table 1: Prefixes and namespaces used within the SAREF4ENVI ontology

### 4.2 SAREF4ENVI

### 4.2.1 General overview

A graphical overview of the SAREF4ENVI ontology is provided in Figure 1.

In such figure, grey rectangles are used to denote classes created in the ontology while white rectangles denote reused classes. For all the entities, it is indicated whether they are defined in the extension or in other ontologies by the prefix included before their identifier, that is, if the element is defined in SAREF4ENVI there is no prefix added and if the element is reused from another ontology it is indicated by a prefix according to Table 1.

Arrows are used represent properties between classes and to represent some RDF, RDF-S and OWL constructs, more precisely:

- Plain arrows with white triangles represent the rdfs:subClassOf relation between two classes. The origin of the arrow is the class to be declared as subclass of the class at the destination of the arrow.
- Dashed arrows between two classes indicate a local restriction in the origin class, i.e. that the object property can be instantiated between the classes in the origin and the destination of the arrow. The identifier of the object property is indicated within the arrow.
- Dashed arrows with identifiers between stereotype signs (i.e. "<<>>") refer to OWL constructs that are applied to some ontology elements, that is, they can be applied to classes or properties depending on the OWL construct being used.
- Dashed arrows with no identifier are used to represent the rdf:type relation, indicating that the element in the origin of the arrow is an instance of the class in the destination of the arrow.

Datatype properties are denoted by rectangles attached to the classes, in an UML-oriented way. Dashed boxes represent local restrictions in the class, i.e. datatype properties that can be applied to the class it is attached to.

Individuals are denoted by grey rectangles (or white ones in the case of being reused from other ontologies) in which the identifier is underlined.

The representation of additional property axioms (functional, inverse functional, transitive, and symmetric) that are being used in the diagram is shown in the legend of Figure 1.

Clause 4.2.2 to clause 4.2.7 describe the different parts of the SAREF4ENVI extension describing the different conceptual modules of the ontology.

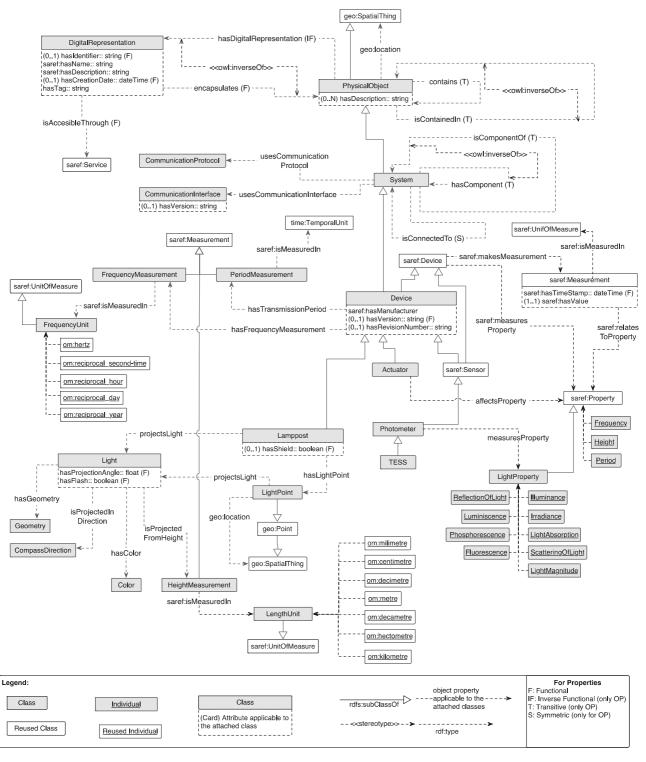


Figure 1: SAREF4ENVI overview

### 4.2.2 Physical Object Hierarchy

In SAREF4ENVI, the SAREF ontology has been extended with various elements to describe different physical objects, devices, and their characteristics.

Apart from extending the saref:Device class with the s4envi:Device class, a hierarchy has been defined also including the classes s4envi:PhysicalObject, s4envi:System and s4envi:Actuator in the upper levels. In order to represent sensors from the light pollution domain, the classes s4envi:Photometer and s4envi:TESS (a specific type of photometer) have been included extending the hierarchy. Such classes are organized in the hierarchy shown in Figure 2.

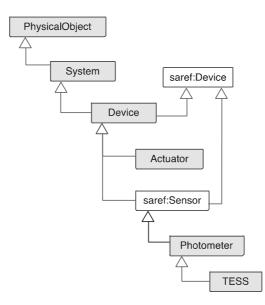


Figure 2: Physical Object hierarchy

### 4.2.3 Devices and Measurements

Devices and measurements are depicted in Figure 3. This model represents an n-ary pattern that allows users to relate different measurements from a given sensor for different properties measured in different units. That is, the saref:Measurement class aims at describing a measurement of a physical quantity (using the saref:hasValue property) for a given saref:Property and according to a given saref:UnitOfMeasure.

This pattern enables to differentiate between properties and the measurements made for such properties and to store measurements for a concrete property in different units of measurement.

Furthermore, it allows adding a timestamp (using the saref:hasTimeStamp property) to identify when the measurement applies to the property, which can be used either for single measurements or for series of measurements (e.g. measurement streams).

It is worth noting that this modelling was included in SAREF 2.0 after the SAREF4ENVI extension was developed. This pattern was first included in the SAREF4ENVI and SAREF4BLDG extensions and then proposed to be extrapolated to SAREF 2.0; this explains why the prefix used for this part of the model refers to SAREF instead of to SAREF4ENVI. However, as its origin is in the SAREF4ENVI and SAREF4BLDG extensions requirements and models, the explanations are kept in the present document.

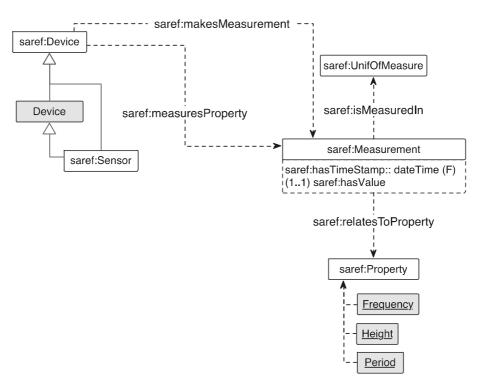


Figure 3: Sensor and measurement model

Table 2 summarizes the restrictions that characterize a saref:Measurement.

Property	Definition
saref:hasTimestamp only xsd:dateTime	The timestamp of a measurement is represented only by
	xsd:dateTime.
saref:hasValue exactly 1 xsd:float	A measurement should have exactly one value represented
	using xsd:float.
saref:hasValue only xsd:float	The value of a measurement is represented only by xsd:float.
saref:isMeasuredIn exactly 1 saref:UnitOfMeasure	A measurement should have exactly one unit of measurement
	which should be instance of saref:UnitOfMeasure.
saref:isMeasuredIn only saref:UnitOfMeasure	The unit of measurement of a measurement is represented only
	by instances of the class saref:UnitOfMeasure.
saref:relatesToProperty exactly 1 saref:Property	A measurement should be related exactly to one property which
	should be instance of saref:Property.
saref:relatesToProperty only saref:Property	The property to which a measurement is related to is
	represented only by instances of the class saref: Property.

Table 3 summarizes the restrictions that characterize a saref:Sensor.

### Table 3: Restrictions of the saref:Sensor class

Property	Definition
saref:makesMeasurement <b>only</b> saref:Measurement	The measurement made by a sensor is represented only by instances of the class saref:Measurement.
	The property measured by a sensor is represented only by instances of the class saref:Property.

### 4.2.4 Devices

Figure 4 represents the s4envi:Device class which is extended from saref:Device; therefore, the new class inherits the properties defined in the SAREF ontology for saref:Device, such as saref:hasManufacturer. In addition, the class has been complemented with the properties s4envi:hasFrequencyMeasurement and s4envi:hasTransmissionPeriod in order to model the frequency with which a device makes measurements and its period for transmitting such measurements. Both relationships are represented by n-ary relationships modelled by the classes s4envi:FrequencyMeasurement and s4envi:PeriodMeasurement, which are subclasses of saref:Measurement. The specific value for the frequency and the period is indicated by the datatype property saref:hasValue, which is inherited from the class saref:Measurement.

As the temporal units of measurement are already defined in SAREF by means of the class time:TemporalUnit, there has been no need for defining new units for s4envi:PeriodMeasurement. However, new units of measurement are needed to represent frequencies; therefore, saref:UnitOfMeasure class has been extended with the class s4envi:FrequencyUnit, including the main instances from the OM units of measurement ontology to measure frequency, such as om:hertz, om:reciprocal\_second-time, om:reciprocal\_hour, om:reciprocal\_day, and om:reciprocal\_year. It is worth noting that the user is free to use other units of measurement if required.

Finally, s4envi: Actuator has been added according to the domain expert requirements in order to represent devices that can act (s4envi:affectsProperty) over properties as shown in Figure 4.

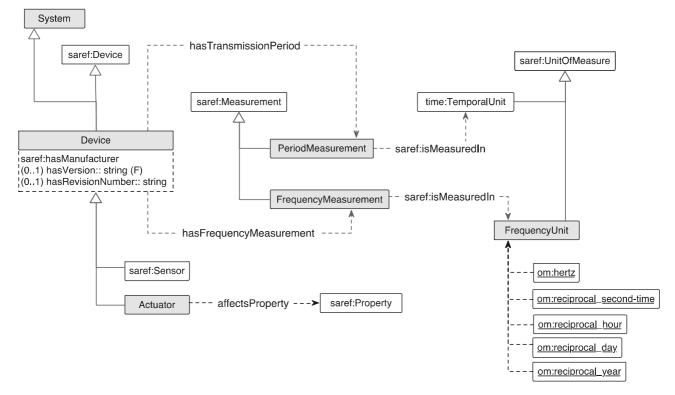


Figure 4: Device model

Table 4 summarizes the restrictions that characterize a s4envi:Device.

#### Table 4: Restrictions of the s4envi:Device class

Property	Definition
saref:hasManufacturer only xsd:string	Manufacturers of the device are represented only by xsd:string.
s4envi:hasFrequencyMeasurement only	The frequency of a device for making measurements is represented
s4envi:FrequencyMeasurement	only by instances of s4envi:FrequencyMeasurement.
s4envi:hasRevisionNumber max 1 xsd:string	A device can have one revision number at most.
s4envi:hasRevisionNumber only xsd:string	The revision number of a device is represented only by xsd:string.
s4envi:hasTransmissionPeriod only	The transmission period of a device is represented only by instances
s4envi:PeriodMeasurement	of s4envi:PeriodMeasurement.
s4envi:hasVersion <b>max</b> 1 xsd:string	A device can have one version at most.
s4envi:hasVersion only xsd:string	The version of a device is represented only by xsd:string.
s4envi:isContainedin only s4envi:PhysicalObject	A device can be contained in entities represented only by instances
	of s4envi:PhysicalObject.

Table 5 summarizes the restrictions that characterize a s4envi: FrequencyMeasurement.

#### Table 5: Restrictions of the s4envi:FrequencyMeasurement class

Property	Definition
saref:isMeasuredIn exactly 1 s4envi:FrequencyUnit	A frequency measurement should have exactly one unit of
	measurement which should be instance of saref:FrequencyUnit.
saref:relatesToProperty value s4envi:Frequency	A frequency measurement relates to a property represented by
	the instance s4envi:Frequency.

Table 6 summarizes the restrictions that characterize a s4envi:PeriodMeasurement.

### Table 6: Restrictions of the s4envi:PeriodMeasurement class

Property	Definition
	A period measurement should have exactly one unit of
	measurement which should be instance of saref:TemporalUnit.
saref:relatesToProperty value s4envi:Period	A period measurement relates to a property represented by the
	instance s4envi:Period.

Table 7 summarizes the restrictions that characterize a s4envi:Actuator.

### Table 7: Restrictions of the s4envi:Actuator class

Property	Definition
s4envi:affectsProperty only saref:Property	An actuator affects entities represented only by instances of
	saref:Property.

### 4.2.5 Systems and Physical Objects

As already observed in Figure 2, according to the requirements extracted from uses cases and domain experts, it was necessary to include more general information about systems and physical objects, which are superclasses of devices, in order to provide a general framework for representing communications, componency, and digital representations. This section focuses on these additional classes included in SAREF4ENVI that model how to access physical objects and their components.

Figure 5 represents the class s4envi:System and its properties. It can observed that a system can be composed of other systems and this is represented by the property s4envi:hasComponent and its inverse s4envi:isComponentOf. A system can also be connected to other systems, represented by the s4envi:isConnectedTo property.

The communication protocol and interface that a system might use are represented by the classes s4envi:CommunicationProtocol and s4envi:CommunicationInterface, respectively.

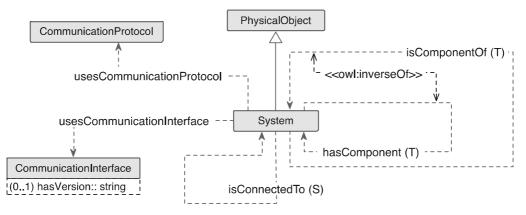


Figure 5: System model

Table 8 summarizes the restrictions that characterize a s4envi:System.

### Table 8: Restrictions of the s4envi:System class

Property	Definition
s4envi:hasComponent <b>only</b> s4envi:System	A system can have as components entities represented only by instances of s4envi:System.
s4envi:isComponentOf <b>only</b> s4envi:System	A system can be component of entities represented only by instances of s4envi:System.
s4envi:isConnectedTo <b>only</b> s4envi:System	A system can be connected to entities represented only by instances of s4envi:System.
s4envi:usesCommunicationInterface <b>only</b> s4envi:CommunicationInterface	A system uses communication interfaces represented only by instances of s4envi:CommunicationInterface.
s4envi:usesCommunicationProtocol only s4envi:CommunicationProtocol	A system uses communication protocols represented only by instances of s4envi:CommunicationProtocol.

Table 9 summarizes the restrictions that characterize a s4envi:CommunicationInterface.

### Table 9: Restrictions of the s4envi:CommunicationInterface class

Property	Definition
s4envi:hasVersion max 1 xsd:string	A communication interface can have one version at most.
s4envi:hasVersion only xsd:string	The version of a communication interface is represented only by
	xsd:string.

The model represented in Figure 6 supports the representation of services that allow the access to digital representations of a given physical object (e.g. devices, sensors, etc.). The main entity in this model is s4envi:PhysicalObject that represents a general class for devices and systems and any other entity with a physical representation in order to make the model extensible to other domains. Such object can have digital representations (s4envi:DigitalRepresention) that can be accessed through services (saref:Service).

In addition, the digital representation can be linked back to the physical object that it encapsulates by means of the property s4envi:encapsulates, defined as inverse of s4envi:hasDigitalRepresentation. It is worth noting that s4envi:hasDigitalRepresentation is defined as inverse functional since a digital representation can encapsulate only one object.

Finally, the relation between a physical object and its location is represented by the reused property geo:location. In addition, s4envi:PhysicalObject is declared to be subclass of geo:SpatialThing.

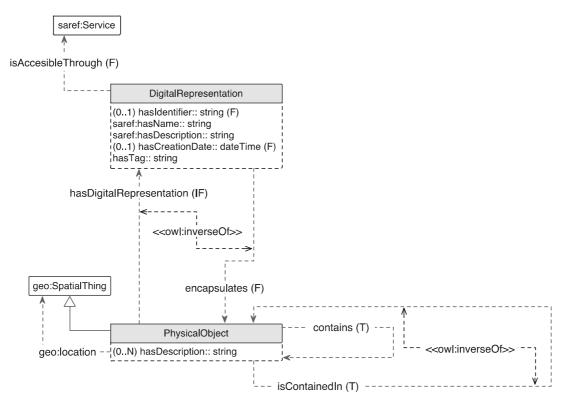


Figure 6: Physical object and digital representation model

Table 10 summarizes the restrictions that characterize a s4envi:DigitalRepresentation.

Property	Definition
s4envi:encapsulates only s4envi:PhysicalObject	A digital representation encapsulates objects represented
	only by instances of s4envi:PhysicalObject.
s4envi:hasCreationDate max 1 xsd:dateTime	A digital representation can have one creation date at most.
s4envi:hasCreationDate only xsd:dateTime	The value of a creation date is represented only by
	xsd:dateTime.
hasDescription only xsd:string	The value of a description is represented only by xsd:string.
s4envi:hasIdentifier max 1 xsd:string	A digital representation can have one identifier at most.
s4envi:hasIdentifier only xsd:string	The value of an identifier is represented only by xsd:string.
saref:hasName only xsd:string	The value of a name is represented only by xsd:string.
s4envi:hasTag only xsd:string	The value of a tag is represented only by xsd:string.
s4envi:isAccesibleThrough only saref:Service	A digital representation is accessible through entities
	represented only by instances of saref:Service.

Table 11 summarizes the restrictions that characterize a s4envi: PhysicalObject.

### Table 11: Restrictions of the s4envi:PhysicalObject class

Property	Definition
s4envi:contains <b>only</b> s4envi:PhysicalObject	A physical object contains entities represented only by instances of s4envi:PhysicalObject.
saref:hasDescription <b>only</b> xsd:string	The value of a description is represented only by xsd:string.
s4envi:hasDigitalRepresentation <b>only</b> s4envi:DigitalRepresentation	A physical object has a digital representation represented only by instances of s4envi:DigitalRepresentation.
geo:location <b>only</b> geo:SpatialThing	A physical object can be located only at entities represented by instances of geo:SpatialThing.

### 4.2.6 Photometers

A photometer, in general, is an instrument that measures light intensity or optical properties of solutions or surfaces. In general a s4envi:Photometer is an entity that observes some s4envi:LightProperty, in a way of paraphrasing the axiom shown in Figure 7. In such figure, it can also be observed that a particular case of photometer is a s4envi:TESS (Telescope Encoder and Sky Sensor). It is worth noting that other particular photometers could be added by extending the s4envi:Photometer class when reusing this extension.

Furthermore, Figure 7 also shows the main light properties that can be observed by a photometer. These properties are represented as instances, for example s4envi:Luminiscence, of the class s4envi:LightProperty.

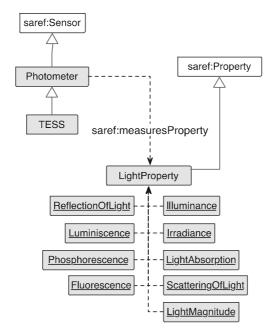


Figure 7: Photometer and light property model

Table 12 summarizes the restrictions that characterize a s4envi:Photometer.

### Table 12: Restrictions of the s4envi:Photometer class

Property	Definition
saref:measuresProperty <b>some</b> s4envi:LightProperty	A photometer should measure some entity represented by
	an instance of the class s4envi:LightProperty.

### 4.2.7 Lampposts, Light Points and Light

Figure 8 represents the model to represent lampposts and their possible light points using the classes s4envi:Lamppost and s4envi:LightPoint. It can also be indicated that a lamppost can have one or more light points by using the s4envi:hasLightPoint object property.

In this model both lampost and light points are allowed to be agents that project light (represented by the property s4envi:projectsLight). In this sense, one lamppost could directly project light or in a more complex scenario a lamppost could have different light points being these light points in charge of projecting the light.

Finally, s4envi:LightPoint has been defined as subclass of geo:Point as it is a point located in a given space and it can inherit the mechanism to express its latitude, altitude and longitude from geo:Point.

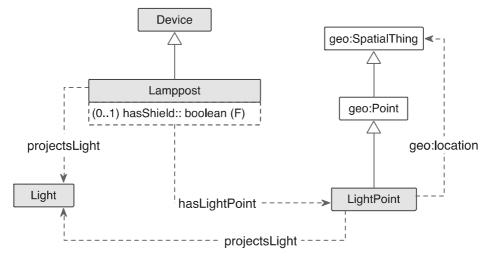


Figure 8: Lamppost and light point model

Table 13 summarizes the restrictions that characterize a s4envi:Lamppost.

Property	Definition
s4envi:hasLightPoint <b>only</b> s4envi:LightPoint	A lamppost has as light points entities represented only by instances of s4envi:LightPoint.
s4envi:hasShield <b>only</b> xsd:boolean	The value of a whether a lamppost has a shield is represented only by xsd:boolean.
s4envi:projectsLight only s4envi:Light	A lamppost projects lights that are represented only by instances of s4envi:Light.

Table 14 summarizes the restrictions that characterize a s4envi:LightPoint.

### Table 14: Restrictions of the s4envi:LightPoint class

Property	Definition
geo:location only geo:SpatialThing	A light point can be located only at entities represented by
	instances of geo:SpatialThing.
s4envi:projectsLight only s4envi:Light	A light point projects lights that are represented only by
	instances of s4envi:Light.

The model depicted in Figure 9 represents the light characteristics. It can be observed that a light is projected in a certain angle, in a given direction and from a given height, represented by the properties s4envi:hasProjectionAngle (datatype property), s4envi:isProjectedInDirection (object property) and s4envi:isProjectedFromHeight (object property), respectively.

The angle is represented by a float indicating the degrees of the cone of light that the light emits. Besides, the direction can be represented by instances of the class s4envi:CompassDirection that could represent values such as North, South, Northwest, etc.

The height from which a light is projected is modelled as a subclass of saref:Measurement, namely s4envi:HeightMeasurement, as in this case it is necessary to indicate the value of such measure, inherited from saref:Measurement, and the unit of measurement used. That is, an n-ary pattern is used here.

The colour of the light emitted is represented by the objet property s4envi:hasColor and its values should be instantiated as individuals of the class s4envi:Color. Similarly, the geometry of a light can be indicated by means of the s4envi:hasGeometry object property and its values would belong to the class s4envi:Geometry.

Finally, it could be indicated whether a light has a flash by using the s4envi:hasFlash datatype property.

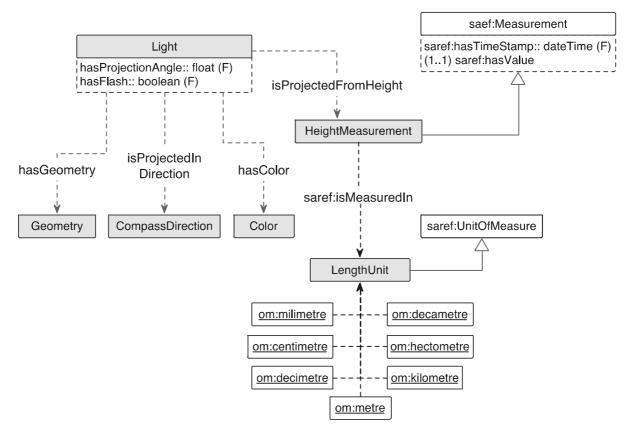


Figure 9: Light model

Table 15 summarizes the restrictions that characterize a s4envi:Light.

Table 15:	Restrictions	of the	s4envi:Lig	ght class
-----------	--------------	--------	------------	-----------

Property	Definition
s4envi:hasColor <b>only</b> s4envi:Color	A light can have a colour represented only by instances of s4envi:Color.
s4envi:hasFlash <b>only</b> xsd:boolean	The value of a whether a light has flash is represented only by xsd:boolean.
s4envi:hasGeometry <b>only</b> s4envi:Geometry	A light can have a geometry represented only by instances of s4envi:Geometry.
s4envi:hasProjectionAngle <b>only</b> xsd:float	The value of the projection angle of a light is represented only by xsd:float.
s4envi:isProjectedFromHeight only	The height from which a light is projected is represented
s4envi:HeightMeasurement	only by instances of the class s4envi:HeightMeasurement.
s4envi:isProjectedInDirection only	The direction in which a light is projected is represented
s4envi:CompassDirection	only by instances of the class s4envi:ComprassDirection.

### 4.3 Observations about SAREF4ENVI

In the following, several observations about potential uses of the SAREF4ENVI ontology are listed.

First of all, it is worth reminding here that a TESS is an example of a particular photometer, other photometers could be included by extending the class s4envi:Photometer.

In addition, in order to include other physical objects or devices related to environmental measurements in other use cases, the different classes included in the ontology could be extended. For example, s4envi:Photometer should be extended to represent CO<sub>2</sub> sensors; in that case, the saref:Property hierarchy should be extended with the properties that CO<sub>2</sub> sensors might measure following the guidelines presented in this extension.

The approach followed to develop the SAREF4ENVI extension was a mix of approaches:

- a) bottom-up in the sense that new models have been developed from a set of requirements and data taken from domain experts and users (as explained in ETSI TR 103 411 [i.1]); and
- b) top-down in the sense that the ontology development has been driven by an already existing ontology which defines top concepts and relations that should be extended for a particular domain.

Following the process defined in ETSI TR 103 411 [i.1], ontological engineers analysed the documentation ([i.2] and [i.3]) and data provided from ontology users (in this case software developers) and experts in the light pollution domain through different interviews with them. After that, a first version of the potential requirements for building the ontology was produced. Ontology engineers refined such requirements together with the domain experts and users in order to obtain a stable version, by means of on-line and face-to-face meetings. These iterations were in some cases also needed once the ontology was being implemented in order to check whether the modelling decisions taken by ontology engineers were correct.

As mentioned, SAREF concepts have been extended when they needed to be specialized and properties from SAREF have also been reused. In addition, other ontologies have been reused following the SAREF practices. More precisely the following classes have been extended:

- saref:Device with s4envi:Device
- saref:UnitOfMeasure with s4envi:FrequencyUnit and s4envi:LengthUnit
- geo:SpatialThing with s4envi:PhysicalObject
- geo:Point with s4envi:LightPoint

The following classes and properties have also been directly reused:

- saref:Service
- time:TemporalUnit
- saref:hasName
- saref:hasDescription
- saref:isMeasuredIn
- saref:hasManufacturer
- geo:location
- 12 instances from the OM ontology to represent units of measurement

As already commented some entities firstly defined in the SAREF4ENVI and SAREF4BLDG extensions have been included into SAREF 2.0 and now are directly reused, namely:

- saref:Measurement
- saref:makesMeasurement
- saref:measuresProperty
- saref:relatesToProperty

- ETSI TS 103 267: "SmartM2M; Smart Applications; Communication Framework".
- ETSI TS 102 689: "Machine-to-Machine communications (M2M); M2M Service Requirements".

- ETSI TS 118 101: "oneM2M; Functional Architecture (oneM2M TS-0001)".
- ETSI TS 118 102: "oneM2M; Requirements (oneM2M TS-0002)".

## History

Document history		
V1.1.1	January 2017	Publication
V1.1.2	May 2020	Publication